See discussions, stats, and author profiles for this publication at: https://www.researchgate.net/publication/325658943

Effects of dams on riverine biogeochemical cycling and ecology

Article *in* Inland Waters · June 2018 DOI: 10.1080/20442041.2018.1469335

CITATIONS	;	READS	
0		437	
4 author	's:		
A.	Fushun Wang		Stephen Maberly
C. S.	Shanghai University		Centre for Ecology & Hydrology
	71 PUBLICATIONS 558 CITATIONS		184 PUBLICATIONS 6,737 CITATIONS
	SEE PROFILE		SEE PROFILE
	Baoli Wang		Xia Liang
E	The Institute of Surface-Earth System Science		East China Normal University
	66 PUBLICATIONS 637 CITATIONS		36 PUBLICATIONS 262 CITATIONS
	SEE PROFILE		SEE PROFILE

Some of the authors of this publication are also working on these related projects:

DOMAINE: Characterising the nature, origins and ecological significance of DOM in freshwaters. NERC Large Grant 2014-2018. View project

Plant physiology in adversities View project



ISSN: 2044-2041 (Print) 2044-205X (Online) Journal homepage: http://www.tandfonline.com/loi/tinw20

Effects of dams on riverine biogeochemical cycling and ecology

Fushun Wang, Stephen C. Maberly, Baoli Wang & Xia Liang

To cite this article: Fushun Wang, Stephen C. Maberly, Baoli Wang & Xia Liang (2018): Effects of dams on riverine biogeochemical cycling and ecology, Inland Waters, DOI: 10.1080/20442041.2018.1469335

To link to this article: https://doi.org/10.1080/20442041.2018.1469335



Published online: 08 Jun 2018.



Submit your article to this journal 🕑



View related articles



🕖 View Crossmark data 🗹



Check for updates

Effects of dams on riverine biogeochemical cycling and ecology

Fushun Wang,^a Stephen C. Maberly,^b Baoli Wang,^c and Xia Liang^a

^aSchool of Environmental and Chemical Engineering, Shanghai University, Shanghai, China; ^bCentre for Ecology & Hydrology, Lancaster Environment Centre, Lancaster, UK; ^cInstitute of Surface-Earth System Sciences, Tianjin University, Tianjin, China

ABSTRACT

Currently, dam construction is a main and growing global anthropogenic disturbance on rivers. Dams have major effects on the physics, chemistry, and biology of the original river, including altering water circulation and retention time, sedimentation, nutrient biogeochemical cycling (especially greenhouse gas emissions), and the amount and composition of the organisms present. Among those, the effect of dams on the riverine material cycle and ecology is especially concerning because of its close relationship with current global environmental problems such as climate change and ecological deterioration. This review thus mainly focuses on nutrient cycling and ecological changes in a regulated river. In the future, research on reservoir–river systems should focus on (1) processes and mechanisms of nutrient biogeochemical cycles, (2) interaction between these processes and ecological change such as phytoplankton succession, and (3) developing mathematical functions and models to describe and forecast these processes and their future interactions.

ARTICLE HISTORY

Received 22 October 2017 Accepted 23 April 2018

KEYWORDS dam; ecosystem structure and function; greenhouse gas; nutrient; retention time

Introduction

Rivers are the major links connecting the land to the ocean; they deliver fresh water, carbon, energy, and nutrients to estuaries and coastal seas (e.g., Humborg et al. 1997, Jiao et al. 2007). Rivers also link the land with the atmosphere, exchanging heat, influencing the regional climate, and exchanging gases, affecting global biogeochemical cycles and the global climate (Lauerwald et al. 2015). In past decades, with the increasing demands of a growing human population, the natural river has been strongly disturbed by dam construction to generate hydropower, increase water supply and security, control floods, improve navigation, and provide opportunities for recreation (Bednarek 2001). Thus, the natural connectance among land, rivers, and oceans has declined, and material cycling has been affected with important consequences for the biology of the altered ecosystems.

Until the 1970s, however, the environmental impacts of dams were not widely taken into account. In 1972, the Scientific Committee on Problems of the Environment issued a report of man-made lakes as modified ecosystems (SCOPE 1972), which showed earlier concerns about the physical, chemical, and biological impacts of dams on the downstream rivers. In 2000, the World Commission on Dams presented another report, Dams and Development: a Framework for Decision-making (Report of the World Commission on Dams 2000). In 2010, the International Hydropower Association proposed the Hydropower Sustainability Assessment Protocol. Gradually, the effect of dams on rivers and their connected ecosystems has become widely studied (IHA 2010). The Millennium Ecosystem Assessment noted the dramatic increase in dam construction and consequent water storage, to the extent that flows in 60% of the World's large rivers are moderately or strongly affected, and also noted some of the negative consequences to ecosystems (Millennium Ecosystem Assessment 2005).

Generally, dam construction has 3 major consequences: (1) altered river hydrological cycle, exacerbated by artificial regulation such as anti-seasonal storage, which means reservoirs maintain low water levels during rainy seasons for the control of flood peaks but high levels during low water periods for water storage; (2) altered biogeochemical cycles in the impounded river; and (3) altered ecological conditions in the discontinuous river-reservoir system. These processes interact with each other, and their influences can have local, regional, and global effects. Understanding these processes is the scientific basis for understanding the environmental impacts of dam construction and providing sustainable management strategies for the impounded river. This brief review mainly focuses on these processes and, in addition, discusses current "hot" topics about the impounded river.

Historical and current states of river damming

Modern dam construction began in 1900 and boomed from about 1950 with the use of concrete and innovation in excavation (Fig. 1). Currently, ~70% of the world's rivers are intercepted by dams (Kummu and Varis 2007), and in China, >80 000 reservoirs were constructed by the end of 2008, among which were >5000 dams higher than 30 m (http://www.chincold. org.cn). Dams are built to store water for various purposes. Accompanied with the rapid increase of dam construction (from 1948 to 2010), the global active storage capacity of reservoirs grew from about 200 to >5000 km³, >70% of the total global reservoir capacity (7000-8000 km³; Vörösmarty 1997, Zhou et al. 2016). The number of reservoirs will increase in the future with the restart of the hydropower loan project by the World Bank (World Bank 2009) and the motivation to increase renewable energy sources (Hermoso 2017).

Globally, the extent of hydropower development is not balanced. In Europe, North America, and Central America, >70% of the technically feasible hydropower has been utilized, while this value is <4% in Africa (Wang and Dong 2003, Home 2005). The developed countries have a higher level of hydropower utilization than the developing countries. For example, in China, only \sim 24% of the hydropower resource has been exploited, much less than the average value of 60% in developed countries. China also has large regional differences; eastern China has exploited 79.6% of its hydropower resources, but southwestern China, which has the richest hydropower resources, has only exploited 8.5% (Liu et al. 2009). Recently, with the numerous proposals to increase dam construction, the Amazon basin has become a hot area of hydropower development. A Dam Environmental Vulnerability Index was consequently introduced based on (1) the vulnerability of the basin to run-off and erosion that could transport nutrients and pollutants to the river, (2) modification to the hydrological regime

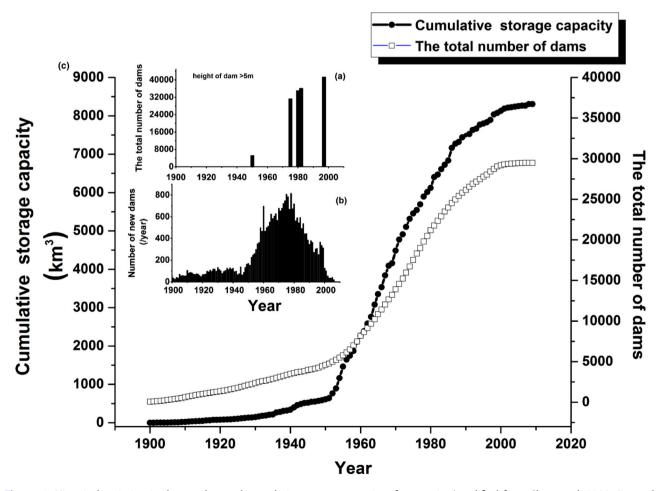


Figure 1. Historical variation in the number and cumulative storage capacity of reservoirs (modified from Chao et al. 2008, Jia et al. 2010). (a) Number of dams in the world with a dam height >5 m (Liu et al. 2009, Jia et al. 2010); (b) number of new dams constructed in the world each year; and (c) total number of dams and the cumulative storage capacity of reservoirs registered in the International Commission On Large Dams (ICOLD; Chao et al. 2008).

and transport of sediment, and (3) quantification of the extent of the river system affected (Latrubesse et al. 2017). With the development of the global economy, especially in developing countries, more dam construction is expected, further intensifying human disturbance on the rivers (Zarfl et al. 2015, Hermoso 2017).

Impacts of river damming on the hydrological cycle and physical characteristics

Seasonal thermal stratification

Reservoir stratification conforms to the classic pattern of lake stratification, especially in hydroelectric reservoirs that are usually deep and thus usually develop seasonal thermal stratification. The densimetric Froude number (F) has been suggested to estimate the stratification tendencies in a reservoir (Ledec and Quintero 2003). Stratification is expected when F < 1, the severity of which increases with a smaller F; when F > 1, stratification is unlikely. For hydroelectric reservoirs, the extent of thermal stratification is influenced by the pattern and extent of water storage and discharge (Fig. 2). One consequence of thermal stratification is that if water is released from the bottom of the reservoir during the period of stratification, water downstream of the dam will greatly differ from that at the reservoir surface, with potential effects on the downstream river for tens of kilometres (Petts1984). This problem could possibly be eliminated by artificially destroying thermal stratification (Lackey

1972, Elçi 2008) or by releasing water from the surface or subsurface.

A reservoir can also affect the downstream river temperature, with consequences for biogeochemical cycling, river ecology, and particularly fish populations. In general, water released from the bottom of a reservoir will be cooler than it would be without the reservoir will water released from the surface of the reservoir will be warmer. In addition, however, reservoirs also dampen the temperature cycle at seasonal, daily, and sub-daily timescales and, in a study of Canadian reservoirs, increased the mean water temperature in September (Maheu et al. 2016).

Storage pattern

Artificial regulation of reservoir water, such as storing or releasing water, changes the flood pulse of the original river, affecting the water balance of the basin and the hydrological condition of the river bank (Liu et al. 2009). After interception by a dam, a significant reduction in the maximum flow occurs in the downstream river (Fig. 3a). In addition, large- and mediumsized reservoirs often have anti-seasonal storage to reduce the reservoir water level in the flood season to cope with flood peaks (e.g., Fig. 3b). This phenomenon is different from a lake, where water level changes correspond to the runoff input minus evaporation and outflow. When cascade reservoirs are constructed, competitive water storage among the reservoirs will occur,

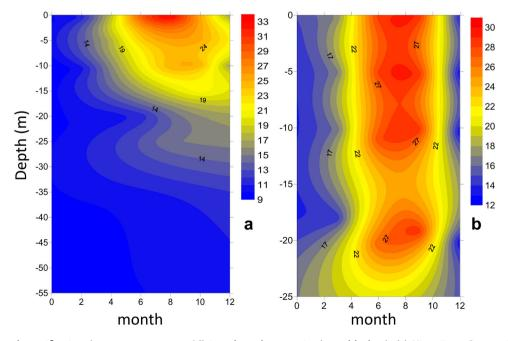


Figure 2. Thermal stratification (water temperature, °C) in selected reservoirs (unpubl. data). (a) Xinanjiang Reservoir with a water retention time >1 year; (b) Wanan Reservoir with a water retention time <2 weeks.

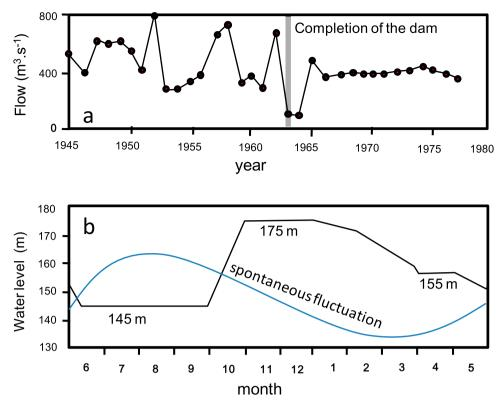


Figure 3. Changes in river flow and water level after river damming. (a) Effects of an upstream reservoir (Lake Powell) on the maximum annual flow of downstream (modified from Chapman 1996); (b) water level change after the Three Gorge Reservoir closure.

reducing water availability in the downstream reaches of the river.

Hydrological retention time

Dam construction obviously changes the retention time of the corresponding river. The retention time within one reservoir can vary between 1 day and several years, greatly prolonging that of the natural river. For continental runoff in free-running river channels with no river damming, the average residence time varies from <16 to 26 d; however, the discharge-weighted global average value is almost 60 d when taking river impounding into account (Vörösmarty and Sahagian 2000). In some strongly regulated river basins, the value can be higher. For example, the water retention time of the Yellow River (upstream of Lijin station; i.e., the whole basin taking into account the 2816 reservoirs), increased from 1year to 4 years after dam construction, ranking the Yellow River in the top 3 in terms of residence time and flow regulation among large river systems in the world (Ran and Lu 2012). The increase of water retention time has a profound effect on the reservoir thermal stratification, riverine elemental cycle, and phytoplankton ecology. For example, with increasing hydraulic retention time, thermal stratification of a waterbody is more likely to occur, and the retention rate of phosphorus in the reservoir is also increased (Duras and Hejzlar 2001). The retention time also has a direct influence on the spatial heterogeneity of the reservoir phytoplankton (Soares et al. 2012). Recent studies show a significant negative exponential relationship between the carbon dioxide (CO_2) release flux and the retention time of reservoirs (Wang et al. 2015).

Effect of dams on riverine material cycling

Sediment transport

Sedimentation within reservoirs is a complex process. The sediment load delivered to the reservoir is controlled by the sediment yield in a basin, and reservoir sedimentation is mainly influenced by the hydraulics of the river, the geometry of the reservoir, and ratio at the entrance to reservoir (width to depth ratio). In addition to sedimentation of material produced in the catchment, stimulation of phytoplankton biomass within the reservoir (discussed later) also produces particulate material that is stored. The distribution of sediment types in a reservoir is shown in Table 1. The reduction in downstream sediment load by reservoir construction may be >75%, as seen in the case studies of Sao Francisco River in Brazil, the Chao Phraya River in Thailand, and the Yellow River in China (Walling 2006). Kummu and Varis

 Table 1. A typical distribution of deposited sediment in a reservoir (USACE 1987).

Particle size	Inlet (%)	Mid-reservoir (%)	Outlet (%)
Sand	5	<1	0
Silt	76	61	51
clay	19	38	49

(2007) reported that the operation of dams on the Mekong main channel had approximately halved the sedimentation from $150-170 \times 10^9$ to 81×10^9 kg annually. The magnitude of global suspended sediment flux to the ocean is still unclear but estimated to be in the range of 9.3 Gt yr⁻¹ (Judson 1968) to >58 Gt yr⁻¹ (Holeman 1968), with recent studies converging around 15–20 Gt yr⁻¹ (e.g., Milliman and Meade 1983, Meybeck 1988, Ludwig et al. 1996, Vörösmarty et al. 2003, Walling 2006).

The great change in fluxes of river suspended sediment into the sea in recent decades reflect the strong anthropogenic activities in the basin. An artificial increase in soil erosion has occurred, and also a decrease in sediment flux caused by soil and water conservation and dam interception during the past decades (Walling 2006, Wang et al. 2016a). Among them, reservoir retention is considered to be the main reason for the reduction of suspended sediment flux in global rivers. Syvitski et al. (2005) estimated the accumulation of sediment in global reservoirs over the past 50 years as 100 billion metric tons (Syvitski et al. 2005). The retention of suspended sediments in the reservoirs reduces the reservoir capacity, which negatively affects the ecological environment of the downstream rivers. For example, the lack of sediment in the downstream river leads to habitat reduction, which can increase erosion in the downstream riverbed and estuary.

Major biogeochemical processes in reservoir

Dam construction changes the ecosystem from a "river type" heterotrophic system dominated by benthic biota to a "lake type" autotrophic system based on plankton (Saito et al. 2001). The development of this process is mainly controlled by the retention time and nutrient level of a reservoir. As an autotrophic system develops, the photosynthetic carbon sequestration capacity of the reservoir is strengthened, and dissolved inorganic nutrients are converted to particular material that can be retained. A study on a large reservoir confirmed that the biogeochemical cycle of carbon was enhanced after the river was impounded (Han et al. 2018). Because of the nonconservative geochemical behaviour of carbon (C), nitrogen (N), silicon (Si), and phosphorus (P) in a river, the complex biogeochemical processes in a reservoir significantly change their fluvial fluxes and forms (Fig. 4; Jossette et al. 1999, Ittekkot et al. 2000, Kelly 2001, Hungspreugs et al. 2002, Koszelnik and Tomaszek 2008). Terrestrial organic matter carried by river is usually recalcitrant and not rapidly degraded. Most of

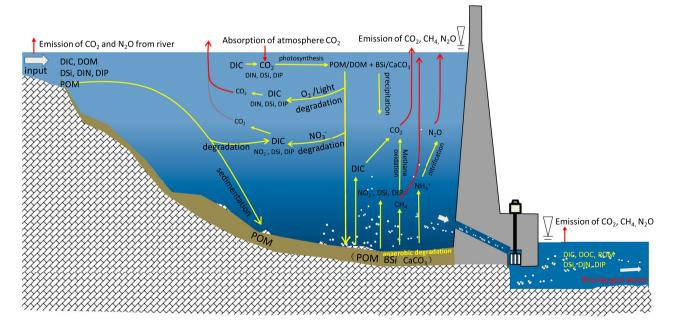


Figure 4. Major biogeochemical processes in a typical reservoir. Red lines refer to the GHGs emission. Yellow lines are the main geochemical processes in reservoirs (e.g., degradation, nitrification, sedimentation, methane oxidation). DIC = dissolved inorganic carbon; DOM = dissolved organic matter; DSi = dissolved silicon; DIN = dissolved inorganic nitrogen; DIP = dissolved inorganic phosphorus; BSi = biogenic silicon; POM = particulate organic matter.

this organic matter is buried in the reservoir sediments, and only a small part is decomposed within the reservoir. By contrast, organic matter newly formed in a reservoir by photosynthesis can decompose rapidly during settlement, returning inorganic C, N, P, and other resources to the waterbody (Fig. 4). Material that decomposes within a few centimetres of the surface of the sediment can lead to denitrification, methanogenesis, and the generation of greenhouse gases (GHGs) such as CO₂, methane (CH₄), and nitrous oxide (N₂O; Fig. 4). According to the research results of Wang et al. (2012), 70% of the newly deposited organic carbon (OC) is decomposed within 12 years, and the remaining part will be retained in sediment in the form of refractory OC (Wang et al. 2012). In addition, unlike natural lakes, artificial reservoirs usually use the bottom water release mode for hydrologic regulation and hydropower generation; therefore, the reducing substances and GHGs in the bottom water of the reservoir are released downstream.

Nutrient retention

The complicated geochemical process within a reservoir and deep water release from the dam greatly change the nutrient speciation and fluxesnts in a river. These modified nutrients are then transported to the downstream river and, finally, influence the ecosystem of the estuary and marginal sea (e.g., Humborg et al. 1997, Jiao et al. 2007).

The first concern on the consequences of dams on nutrient retention was about Si. Because dissolved Si is an essencial element for the growth of diatoms, the lack of Si in water and the imbalance in the proportion of Si, N, and P will lead to the succession of aquatic primary producers from diatom to non-diatom. Humborg et al. (1997) found that after the completion of the Iron Gate Reservoir in the late 60s of last century, the flux of Si transported by The Danube was greatly reduced. They estimated that about 600 kton of dissolved Si was retained in the Iron Gate Reservoir every year (Humborg et al. 1997). The large amount of Si retention has caused a rapid succession of diatoms to non-diatoms in the coastal waters of the Black Sea and significantly changed the structure and function of the marine ecosystem. Friedl et al. (2004) recalculated the continuous mass balance data and found that the Iron Gate dams only intercepted 4% of the dissolved Si. Based on this estimate, they noted that most Si retention may occur in the newly built reservoirs in the upper reaches of the Danube, not in the Iron Gate (Friedl et al. 2004). Undoubtedly, dam construction results in a significant Si retention and decrease in the flux of dissolved Si (DSi) to the sea (Humborg et al. 1997, 2006, Wang et al. 2010, Maavara et al. 2014), with potential consequences for coastal primary productivity (Gong et al. 2006). At the global scale, the retention of DSi (as SiO₂) in lakes and reservoirs is 163 Gmol yr⁻¹ (9.8 Tg yr⁻¹), and the total active Si retained is 372 Gmol yr⁻¹ (22.3 Tg yr⁻¹; Maavara et al. 2014).

In freshwater sysytems, P is often a major limiting factor for primary productivity and is easily adsorbed by suspended sediment, which leads to a higer retention rate of P in reservoirs. The long-term accumulation of P in reservoirs potentially risks eutrophication if it is released to the water, as can occur during sediment-surface anoxia (Wang et al. 2016b); however, P retention also reduces the nutrient transport of P downstream. For example, because the 2 dams were built in the upper reaches of the Kootena Lake in Canada, the P input to the lake has declined sharply, directly reducing plankton abundance and the productivity of fisheries on the lake (Friedl and Wüest 2002). Although the P retention rate varies greatly among reservoirs, a reservoir generally is still a P sink. Recently, Maavara et al. (2015, 2017) estimated the global P and OC retention by river damming. Total P (TP) trapped in the global reservoirs was estimated as 22 Gmol yr⁻¹ in 1970 and 42 Gmol yr⁻¹ in 2000, and retention of reactive P was 9 Gmol yr^{-1} in 1970 and 18 Gmol yr^{-1} in 2000; however, the global TP loading to rivers had changed in the same period, but only from 312 to 349 Gmol yr^{-1} . Consequently, the rapid increase of TP and reactive P retention was mainly caused by the rapid expansion of dam construction between 1970 and 2000 (Maavara et al. 2015), and the volume of reservoirs increased from about 3000 km³ in 1970 to almost 6000 km³ in 2000 (Lehner et al. 2011). By 2030, about 17% of the global river TP load is forecast to be sequestered in reservoir sediments, and the main increase will be from Asia and South America, especially in the Yangtze, Mekong, and Amazon drainage basins (Maavara et al. 2015).

The global mineralization of OC in reservoirs exceeds C fixation, and about 75% of OC in reservoir sediments is allochthonous. OC burial in reservoirs is forecast to be about 4.3 Tmol yr⁻¹ by 2030, a 4-fold increase relative to 1970. The net mineralization fluxes (OC mineralization [R] minus primary production [P]) decreased from 2.6 Tmol yr⁻¹ in 1970 to 1.3 Tmol yr⁻¹ by 2000 and is forecast to increase to 2.2 Tmol yr⁻¹ by 2030 because of the many new dams planned for the 21st centrury. Further estimates show that in-reservoir burial plus mineralization eliminates 6.9 Tmol yr⁻¹ of OC, accounting for ~19% of total OC carried by rivers to the oceans by 2030 (Maavara et al. 2017). Comparatively little is known about N retention in impounded rivers, perhaps because of the more complex N cycle in the reservoir-

river system. A case study in a regulated Mediterranean river indicated that the river course below a dam acted as net sinks of total dissolved N, and this high net uptake by organisms (autotrophs and heterotrophs) below dams could reduce N export to downstream ecosystems (von Schiller et al. 2016).

Greenhouse gas emissions

Reservoir GHGs based on C, CO₂, and CH₄ are derived from OC mineralized in the reservoir or direct input of CO_2 produced in the catchment (Maberly et al. 2013), and their emission occurs by diffusion across the airwater interface and, especially for CH₄, ebullition. GHG production and emission fluxes from a reservoir are closely related to reservoir age, latitude, and retention time (Barros et al. 2011, Ometto et al. 2013, Wang et al. 2015, Deemer et al. 2016). The reservoir surface is usually dominated by the diffusive flux of CO₂, even when bottom anoxia leads to high CH₄ production because of conversion of upwardly diffusing CH₄ to CO₂ by methanotrophic bacteria. When water is released from the bottom of the dam, however, CH₄ emissions can be very high. This source possibly contributes 50-90% of total CH₄ emissions from tropical or temperate hydroelectric reservoirs (Abril et al. 2005, Kemenes et al. 2007, Maeck et al. 2013).

Rates of surface diffusion of GHGs among reservoirs vary along broad geographic gradients, and low-latitude tropical reservoirs typically emit GHGs at greater rates per unit area than high-latitude temperate and boreal reservoirs (Barros et al. 2011). Barros et al. (2011) ascribed this latitudinal pattern of emission to water temperature and higher flooded biomass in tropical regions, which favours the production of GHGs. Average emissions of 3500 mg m⁻² d⁻¹ of CO₂ and 300 mg m⁻² d⁻¹ of CH₄ have been found in tropical reservoirs compared to CO₂ values of $387 \sim 1400 \text{ mg m}^{-2} \text{ d}^{-1}$ and CH₄ values of $2.8 \sim 55 \text{ mg m}^{-2} \text{ d}^{-1}$ from temperature reservoirs (mostly hydroelectric reservoirs; St. Louis et al. 2000, Soumis et al. 2005, Lima et al. 2008, Barros et al. 2011). Chanudet et al. (2011) estimated diffusive fluxes to the atmosphere from 2 Southeast Asian subtropical reservoirs to be $-466 \sim 1680 \text{ mg m}^{-2} \text{ d}^{-1}$ for CO₂ and 12.8~190 mg m⁻² d⁻¹ for CH₄, comparable to other tropical reservoirs. Few studies have focused on reservoir N₂O emission. A case study in the Wujiang cascade reservoirs showed that the average flux of N₂O emission from the reservoir surface was about 0.45~0.64 μ mol m⁻² h⁻¹ (Liu et al. 2011), similar to a natural lake, for example Lake Taihu in China (0.41–0.58 μ mol m⁻² h⁻¹; Wang et al. 2009) and Lake Kevaton in Finland $(0.09-0.50 \text{ }\mu\text{mol }\text{m}^{-2} \text{ }h^{-1}$; Huttunen et al. 2003).

Lima et al. (2008) first estimated CH_4 -C emission from the global hydroelectric reservoirs as 100 Tg yr⁻¹; however, Barros et al. (2011) suggested this value was 3 Tg yr⁻¹, with CO₂-C emission of 48 Tg yr⁻¹ in the hydroelectric reservoirs, while the values from Hertwich (2013) were 76 and 7.3 Tg yr⁻¹ for CO₂-C and CH₄-C, respectively. The large range in published estimates could be caused by the different estimates of global reservoir surface (Mendonça et al. 2012, Teodoru et al. 2012, Mosher et al. 2015), and possibly high spatial heterogeneity of CO₂ and CH₄ fluxes along long and narrow reservoirs.

Effect of dams on riverine ecology

River continuum concept

The river continuum concept describes the longitudinal gradient of physical conditions such as geomorphological and hydrological factors in pristine rivers (Vannote et al. 1980, Tornwall et al. 2015). Biological communities are adapted to these gradients and vary predictably along the river from the headwaters to the mouth. The headwater regime is strongly heterotrophic (the ratio of photosynthesis to respiration [P/R] < 1) and has coarse particular matter and invertivores as the main biological species. The mid-regime is autotrophic (P/R > 1) and has fine particular matter and piscivorous, invertivorous, and planktivorous species. Finally, the downstream regime gradually returns to heterotrophy due to turbidity (Fisher 1977, Vannote et al. 1980). Dams interrupt the river continuum altering geomorphology, water quality, temperature regime, and flow regime, and result in upstream-downstream shifts in biotic and abiotic patterns and processes. The serial discontinuity concept views impoundments as major disruptions to longitudinal resource gradients along river courses (Ward and Stanford 1983, 1995). The impacts under impoundment have been studied with respect to geomorphology, temperature, flow, invertebrates, fish, and other factors (e.g., Kondolf 1997, Jakob et al. 2003, Poff and Zimmerman 2010, Jones 2011, Winemiller et al. 2016). For example, in regulated rivers the deviation in flow from the natural regime may shorten food chains and reduce aquatic biodiversity, thus altering the structure and function of rivers (Power et al. 1996, Wu et al. 2004). Periphyton biomass recovers quickly from the disturbance cause by a reservoir, usually within 5 km downstream, while benthic invertebrate richness varies considerably, with both increases and reductions observed at near-dam sites and varying in recovery downstream (Ellis and Jones 2013, 2016). Therefore, the aquatic ecology of dammed rivers is unpredictable. Below we highlight

the effects of damming a river on the phytoplankton and fish communities.

Phytoplankton

As the main primary producers, river phytoplankton succession after damming is an important issue. Dams can cause major changes in the phytoplankton community in the river, estuary, and adjacent sea (e.g., Humborg et al. 1997, Jiao et al. 2007). In a river-reservoir unit, the dominant Bacillariophyta (diatoms) in rivers change to coexisting Bacillariophyta, Chlorophyta (green algae), and Cyanophyta (blue-green algae) in mesotrophic reservoirs or shift to dominance by Cyanophyta in eutrophic reservoirs (Wang et al. 2013). Phytoplankton succession in the impounded river is not directly caused by the physical obstruction of the dam but can be attributed to changes in hydrological and geochemical conditions after damming. For example, phytoplankton community succession in karst cascading reservoirs was influenced by Si and P stoichiometry (Wang et al. 2014a), whereas in a tributary of the Three Gorges Reservoir, phytoplankton diversity was controlled by hydraulic retention time and nutrient limitation (Xiao et al. 2016). Phytoplankton dynamics in the impounded river is nonlinear, and the mechanisms responsible need further research. Bacteria, heterotrophic nanoflagellates, ciliates, and zooplankton usually show similar longitudinal variation to phytoplankton from river inflow to the dam reservoir, and in addition to retention time and temperature, bacterial community composition can be affected by allochthonous or autochthonous input of OC (Simek et al. 2008, 2011). Generally, the study of the effect of dams on riverine ecology is still at an initial stage, especially from the aspect of the coupling of ecological shifts and nutrient biogeochemical cycle.

Fish

The effect of dams on fish ecology (e.g., spawning, migration, and diversity) has long been a concern (e.g., Bonner and Wilde 2000, Ziv et al. 2012, Winemiller et al. 2016). Regionally, the construction of the Three Gorges Reservoir, for example, resulted in a substantial decline in carp larval abundance of the middle Yangtze River (Wang et al. 2014b). For example, the Three Gorges Dam and Gezhouba Dam on the Yangtzi River threaten the Chinese sturgeon (*Acipenser sinensis*) by interrupting its migratory pathway to upstream spawning grounds (Xie 2003). In a river-reservoir unit, the lotic fish species prefer the fluvial zone, the running-water fish species prefer the lentic zone. In addition, a shift

from lotic to lentic habitat induced by damming could decrease lotic aboriginal fish species and increase exotic fish species (Fan et al. 2015). Globally, dam obstruction decreases fish biodiversity, and catadromous or anadromous taxa such as lampreys (*Lampetra* spp.), eels (*Anguilla* spp.), and shads (*Alosa* spp.) are at particular risk of species loss (Fu et al. 2003, Liermann et al. 2012). In addition, different types of hydropower turbines have different effects on fish; Kaplan horizontal bulb turbines are reportedly less deleterious than vertical axis turbines typically used in accumulation reservoirs (Cella-Ribeiro et al. 2017).

Concluding remark

The construction of dams for various purposes, but particularly hydropower, is booming (Zarfl et al. 2015) and likely to accelerate. Given the complex interactions among the land, rivers, estuaries, and the atmosphere, the consequences of dam building will inevitably have complex knock-on, ecological, and social effects. International initiatives such as the Paris Agreement reached at the 21st Conference of Parties (COP21; also called the 2015 Paris Climate Conference) in December 2015 are encouraging countries to move toward a greater reliance on renewable energy production. Hydropower currently accounts for >80% of renewable energy (Zarfl et al. 2015). Hermoso (2017) noted that while this might prove beneficial for global C emissions, it would likely prove detrimental to local freshwater ecosystems; consequently, a requirement for international guidance and legislation has been implemented to evaluate the benefits of new dam construction compared to the ecological and societal costs. Clearly, the need for robust scientific evidence for these evaluations is urgent and growing. Currently, although numerous case studies exist at specific sites, it is difficult account for regional heterogeneity in conditions to produce advice at a global scale. In the role of reservoirs in global biogeochemical cycling, future research should focus on the following aspects: (1) investigating processes and mechanisms of nutrient biogeochemical cycles; (2) coupling these cycles with ecological conditions, such as phytoplankton succession; (3) developing mathematical functions and models to describe and forecast these processes and their interaction with local, regional, and global factors; and (4) producing strategies and measures to mitigate negative ecological effects of a dam on a river ecosystem.

Acknowledgements

We thank Shuang Li, Yong Qin, and Waiwaiphyoe for their help in preparing figures and references. The study was funded by the National Key R&D Program of China (No.2016YFA0601000), the National Natural Science Foundation of China (Nos.41573064, U1612441, and 41473082) and the UK Natural Environment Research Council.

References

- Abril G, Guérin F, Richard S, Delmas R, Galy Lacaux C, Gosse P, Tremblay A, Varfalvy L, Santos MAD, Matvienko B. 2005. Carbon dioxide and methane emissions and the carbon budget of a 10-year old tropical reservoir (Petit Saut, French Guiana). Glob Biogeochem Cy. 19:332–336.
- Barros N, Cole JJ, Tranvik LJ, Prairie YT, Bastviken D, Huszar VLM, Giorgio PD, Roland F. 2011. Carbon emission from hydroelectric reservoirs linked to reservoir age and latitude. Nat Geosci. 4:593–596.
- Bednarek AL. 2001. Undamming rivers: a review of the ecological impacts of dam removal. Environ Manage. 27:803– 814.
- Bonner TH, Wilde GR. 2000. Changes in the Canadian river fish assemblage associated with reservoir construction. J Freshw Ecol. 15:189–198.
- Cella-Ribeiro A, Doria CRC, Dutka-Gianelli J, Alves H, Torrente-Vilara G. 2017. Temporal fish community responses to two cascade run-of-river dams in the Madeira River, Amazon basin. Ecohydrology. 10:e1889.
- Chanudet V, Descloux S, Harby A, Sundt H, Hansen BH, Brakstad O, Serça D, Guérin F. 2011. Gross CO₂ and CH₄ emissions from the Nam Ngum and Nam Leuk sub-tropical reservoirs in Lao PDR. Sci Total Environ. 409:5382–5391.
- Chao BF, Wu YH, Li YS. 2008. Impact of artificial reservoir water impoundment on global sea level. Science. 320:212–214.
- Chapman D. 1996. Water quality assessments: a guide to the use of biota, sediments and water in environmental monitoring: Chapter 8. UNESCO/WHO/UNEPReservoirs. Cambridge (UK): Cambridge University Press.
- Deemer BR, Harrison JA, Li S, Beaulieu JJ, Delsontro T, Barros N, Bezerraneto JF, Powers SM, Santos MAD, Vonk JA. 2016. Greenhouse gas emissions from reservoir water surfaces: a new global synthesis. Bioscience. 66:949–964.
- Duras J, Hejzlar J. 2001. The effect of outflow depth on phosphorus retention in a small, hypertrophic temperate reservoirs with short hydraulic residence time. Int Rev Hydrobiol. 86:585–601.
- Elçi Ş. 2008. Effects of thermal stratification and mixing on reservoir water quality. Limnology. 9:135–142.
- Ellis LE, Jones NE. 2013. Longitudinal trends in regulated rivers: a review and synthesis within the context of the serial discontinuity concept. Environ Rev. 21:136–148.
- Ellis LE, Jones NE. 2016. A test of the serial discontinuity concept: longitudinal trends of benthic invertebrates in regulated and natural rivers of northern Canada. River Res Appl. 32:462–472.
- Fan H, He D, Wang H. 2015. Environmental consequences of damming the mainstream Lancang-Mekong River: a review. Earth-Sci Rev. 146:77–91.
- Fisher SG. 1977. Organic matter processing by a stream-segment ecosystem: Fort River, Massachusetts, U.S.A. Int Rev Hydrobiol. 62:701-727.
- Friedl G, Teodoru C, Wehrli B. 2004. Is the Iron Gate I reservoir on the Danube River a sink for dissolved silica? Biogeochem. 68:21–32.

- Friedl G, Wüest A. 2002. Disrupting biogeochemical cycles consequences of damming. Aquat Sci. 64:55–65.
- Fu C, Wu J, Chen J, Wu Q, Lei G. 2003. Freshwater fish biodiversity in the Yangtze River basin of China: patterns, threats and conservation. Biodivers Conserv. 12:1649–1685.
- Gong GW, Chang J, Chiang KP, Hsyuing TM, Hung CC, Duan SW, Codispoti LA. 2006. Reduction of primary production and changing of nutrient ratio in the East China Seas: effects of the Three Gorges Sam? Geophys Res Lett. 33:L07610.
- Han Q, Wang BL, Liu CQ, Wang FS, Peng X, Liu XL. 2018. Carbon biogeochemical cycle is enhanced by damming in a karst river. Sci Total Environ. 616:1181–1189.
- Hermoso V. 2017. Freshwater ecosystems could become the bigger losers of the Paris Agreement. Glob Change Biol. 23:3433–3436.
- Hertwich EG. 2013. Addressing biogenic greenhouse gas emissions from hydropower in LCA. Environ Sci Technol. 47:9604–9611.
- Holeman JN. 1968. The sediment yield of major rivers of the world. Water Resour Res. 4:737-747.
- Home H. 2005. Experiences of hydropower projects development in the World. China Three Gorges. 12:44–46. Chinese.
- Humborg C, Ittekkot V, Cociasu A, Bodungen BV. 1997. Effect of Danube River dam on Black Sea biogeochemistry and ecosystem structure. Nature. 386:385–388.
- Humborg C, Pastuszak M, Aigars J, Siegmund H, Mörth CM, Ittekkot V. 2006. Decreased silica land-sea fluxes through damming in the Baltic Sea catchment-significance of particle trapping and hydrological alterations. Biogeochemistry. 77:265–281.
- Hungspreugs M, Utoomprurkporn W, Sompongchaiyakul P, Heungraksa W. 2002. Possible impact of dam reservoirs and river diversions on material fluxes to the Gulf of Thailand. Mar Chem. 79:185–191.
- Huttunen JT, Juutinen S, Alm J, Larmola T, Hammar T, Silvola J, Martikainen PJ. 2003. Nitrous oxide flux to the atmosphere from the littoral zone of a boreal lake. J Geophys Res-Atmos. 108:4421–4430.
- [IHA] International Hydropower Association. 2010.Hydropower sustainability assessment protocol. London (UK): International Hydropower Association.
- Ittekkot V, Humborg C, Scháfer P. 2000. hydrological alterations and marine biogeochemistry: a silicate issue? Bioscience. 50:776–782.
- Jakob C, Robinson CT, Uehlinger U. 2003. Longitudinal effects of experimental floods on stream benthos downstream from a large dam. Aquat Sci. 65:223–231.
- Jia JS, Yuan YL, Zheng CY, Ma ZL. 2010. Dam construction in China: statisies, progresses and concerned issues. Water Power. 36:6–10. Chinese.
- Jiao N, ZhangY, ZengY, Gardner W, Mishonov AV, Richardson MJ, Hong N, Pan D, Yan X, Jo Y, et al. 2007. Ecological anomalies in the East China Sea: impacts of the Three Gorges Dam? Water Res. 41:1287–1293.
- Jones NE. 2011. Spatial patterns of benthic invertebrates in regulated and natural rivers. River Res Appl. 29:343–351.
- Jossette G, Leporcq B, Sanchez N, Philippon X. 1999. Biogeochemical mass-balances (C, N, P, Si) in three large reservoirs of the Seine Basin (France). Biogeochemistry. 47:119–146.
- Judson S. 1968. Erosion of the land, or what's happening to our continents? Am Sci. 56:356–374.

- Kelly VJ. 2001. Influence of reservoirs on solute transport: a regional-scale approach. Hydrol Process. 15:1227–1249.
- Kemenes A, Forsberg BR, Melack JM. 2007. Methane release below a tropical hydroelectric dam. Geophys Res Lett. 341:237–254.
- Kondolf GM. 1997. PROFILE: hungry water: effects of dams and gravel mining on river channels. Environ Manage. 21:533–551.
- Koszelnik P, Tomaszek JA. 2008. Dissolved silica retention and its impact on eutrophication in a complex of mountain reservoirs. Water Air Soil Poll. 189:189–198.
- Kummu M, Varis O. 2007. Sediment-related impacts due to upstream reservoir trapping, the Lower Mekong River. Geomorphology. 85:275–293.
- Lackey RT. 1972. Response of physical and chemical parameters to eliminating thermal stratification in a reservoir. J Am Water Resour Assoc. 8:589–599.
- Latrubesse EM, Arima EY, Dunne T, Park E. Baker VR, d'Horta FM, Wight C, Wittmann F, Zuanon J, Baker PA, et al. 2017. Damming the rivers of the Amazon Basin. Nature. 546:363–369.
- Lauerwald R, Laruelle GG, Hartmann J, Ciais P, Regnier PAG. 2015. Spatial patterns in CO₂ evasion from the global river network. Glob Biogeochem Cy. 29:534–554.
- Ledec G, Quintero JD. 2003. Good dams and bad dams: environmental criteria for site selection of hydroelectric projects. Washington (DC): The World Bank, Latin America and Caribbean Region, Environmentally and Socially Sustainable Development Department. Latin America and Caribbean Region Sustainable Development Working Paper No. 16.
- Lehner B, Liermann CR, Revenga C, Vörösmarty C, Fekete B, Crouzet P, Döll P, Endejan M, Frenken K, Magome J, et al. 2011. High-resolution mapping of the world's reservoirs and dams for sustainable river-flow management. Front Ecol Environ. 9:494–502.
- Liermann CR, Nilsson C, Robertson J, Ng RY. 2012. Implications of dam obstruction for global freshwater fish diversity. Bioscience. 62:539–548.
- Lima I, Ramos F, Bambace L, Rosa R. 2008. Methane emissions from large damsas renewable energy resources: a developing nation perspective. Mitig Adapt Strat Gl. 13:193–206.
- Liu CQ, Wang FS, Wang YC, Wang BL. 2009. Responses of aquatic environment to river damming-from the geochemical view. Resour Environ Yangtze Basin. 18:384–396. Chinese.
- Liu X, Liu C, Li S, Wang F, Wang B, Wang Z. 2011, Spatiotemporal variations of nitrous oxide (N_2O) emissions from two reservoirs in SW China. Atmos Environ. 45:5458– 5468.
- Ludwig W, Probst JL, Kempe S. 1996. Predicting the oceanic input of organic carbon by continental erosion. Glob Biogeochem Cy. 10:23–41.
- Maavara T, Dürr HH, Cappellen PV. 2014. Worldwide retention of nutrient silicon by river damming: from sparse data set to global estimate. Glob Biogeochem Cy. 28:842–855.
- Maavara T, Lauerwald R, Regnier P, Van CP. 2017. Global perturbation of organic carbon cycling by river damming. Nat Commun. 8:15347.
- Maavara T, Parsons CT, Ridenour C, Stojanovic S, Dürr HH, Powley HR, Van CP. 2015. Global phosphorus retention by river damming. P Nat Acad Sci USA. 112:15603–15608.

- Maberly SC, Barker PA, Stott AW, De Ville MM. 2013. Catchment productivity controls CO_2 emissions from lakes. Nat Clim Change. 3:391–394.
- Maeck A, DelsontroT, Mcginnis DF, Fischer H, Flury S, Schmidt M, Fietzek P, Lorke A. 2013. Sediment trapping by dams creates methane emission hot spots. Environ Sci Technol. 47:8130–8137.
- Maheu A, St-Hilaire A, Caissie D, El-Jabi N, Bourque G, and Boisclair D. 2016. A regional analysis of the impact of dams on water temperature in medium-size rivers in eastern Canada. Can J Fish Aquat Sci. 73:1885–1897.
- Mendonça R, Barros N, Vidal LO, Pacheco F, Kosten S, Roland F. 2012. Greenhouse gas emissions from hydroelectric reservoirs: what knowledge do we have and what is lacking? In: Liu GX, editor. Greenhouse gases-emission measurement and management. Rijeka (Croatia): InTech; p. 55–77.
- Meybeck M. 1988. How to establish and use world budgets of riverine materials. In: Lerman A, Meybeck M, editor. Kluwer physical and chemical weathering in geochemical cycles. Dordrecht (Netherlands): Academic; p. 247–272.
- Millennium Ecosystem Assessment. 2005. Ecosystems and human well-being: synthesis. Washington (DC): Island Press.
- Milliman JD, Meade RH. 1983. World-wide delivery of river sediment to the oceans. J Geol. 91:1–21.
- Mosher JJ, Fortner AM, Phillips JR, Bevelhimer MS, Stewart AJ, Troia MJ. 2015. Spatial and temporal correlates of greenhouse gas diffusion from a hydropower reservoir in the southern United States. Water. 7:5910–5927.
- Ometto JP, Cimbleris ACP, Santos MAD, Rosa LP, Abe D, Tundisi JG, Stech JL, Barros N, Roland F. 2013. Carbon emission as a function of energy generation in hydroelectric reservoirs in Brazilian dry tropical biome. Energy Policy. 58:109–116.
- Petts GE. 1984. Impounded rivers: perspectives for ecological management. New York: John Wiley & Sons.
- Poff NL, Zimmerman JKH. 2010. Ecological responses to altered flow regimes: a literature review to inform the science and management of environmental flows. Freshwater Biol. 55:194–205.
- Power ME, Dietrich WE, Finlay JC. 1996. Dams and downstream aquatic biodiversity: potential food web consequences of hydrologic and geomorphic change. Environ Manage. 20:887–895.
- Ran L, Lu X. 2012. Delineation of reservoirs using remote sensing and their storage estimate: an example of the Yellow River basin, China. Hydrol Process. 26:1215–1229.
- Report of the World Commission on Dams. 2000. Dams and development: a framework for decision making. London (UK) and Sterling (VA): Earthscan Publications Ltd.
- Saito L, Johnson BM, Bartholow J, Hanna RB. 2001. Assessing ecosystem effects of reservoir operations using food webenergy transfer and water quality models. Ecosystems. 4:105–125.
- SCOPE. 1972. Man-made lakes as modified ecosystems. SCOPE Working Group on Man-made Lakes. Paris (France): International Council of Scientific Unions.
- Simek K, Comerma M, Garcia JC, Nedoma J, Marce R, Armengol J. 2011. The effect of river water circulation on the distribution and functioning of reservoir microbial communities as determined by a relative distance approach. Ecosystems. 14:1–14.

- Simek K, Hornak K, Jezbera J, Nedoma J, Znachor P, Hejzlar J, Seda J. 2008. Spatio-temporal patterns of bacterioplankton production and community composition related to phytoplankton composition and protistan bacterivory in a dam reservoir. Aquat Microb Ecol. 51:249–262.
- Soares MCS, Marinho MM, Azevedo SMOF, Branco CWC, Huszar VLM. 2012. Eutrophication and retention time affecting spatial heterogeneity in a tropical reservoir. Limnologica. 42:197–203.
- Soumis N, Lucotte M, Canuel R, Weissenberger S, Houel S, Larose C, Duchemin É. 2005. Hydroelectric reservoirs as anthropogenic sources of greenhouse gases. In: Lehr JH, Jack K, editor. Water encyclopedia: surface and agricultural water. New York: John Wiley & Sons; p. 203–210.
- St. Louis VL, Kelly CA, Duchemin É, Rudd JWM, Rosenberg DM. 2000. Reservoir surfaces as sources of greenhouse gases to the atmosphere: a global estimate. BioScience. 50:766–775.
- Syvitski JPM, Vorosmarty CJ, Kettner AJ, Green P. 2005. Impact of humans on the flux of terrestrial sediment to the global coastal ocean. Science. 308:376–380.
- Teodoru CR, Bastien J, Bonneville MC, del Giorgio PA, Demarty M, Garneau M, Hélie JF, Pelletier L, Prairie YT, Roulet NT, et al. 2012. The net carbon footprint of a newly created boreal hydroelectric reservoir. Glob Biogeochem Cy. 26:Gb2016.
- Tornwall B, Sokol E, Skelton J, Brown BL. 2015. Trends in stream biodiversity research since the river continuum concept. Diversity. 7:16–35.
- [USACE] US Army Corps of Engineers. 1987. Engineering and design: reservoir water quality analysis. Washington (DC): EM 1110-2-1201.
- Vannote RL, Minshall GW, Cummins KW, Sedell JR, Cushing CE. 1980. The river continuum concept. Can J Fish Aquat Sci. 37:130–137.
- von Schiller D, Aristi I, Ponsatí L, Arroita M, Acuña V, Elosegi A, Sabater S. 2016. Regulation causes discontinuities in nutrient spiraling in Mediterranean rivers. Sci Total Environ. 540:168–177.
- Vörösmarty CJ, Meybeck M, Fekete BM, Sharma KP, Green P, Syvitski JPM. 2003. Anthropogenic sediment retention: major global impact from registered river impoundments. Glob Planet Change. 39:169–190.
- Vörösmarty CJ, Sahagian D. 2000. Anthropogenic disturbance of the terrestrial water cycle. Bioscience. 50:753–765.
- Vörösmarty CJ, Sharma KP, Fekete BM, Copeland AH, Holden J, Marble J, Lough JA. 1997. The storage and aging of continental runoff in large reservoir systems of the world. Ambio. 26:210–219.
- Walling DE. 2006. Human impact on land-ocean sediment transfer by the world's rivers. Geomorphology. 79:192–216.
- Wang B, Liu CQ, Peng X, Wang F. 2013. Mechanisms controlling the carbon stable isotope composition of phytoplankton in karst reservoirs. J Limnol. 72:127–139.
- Wang F, Cao M, Wang B, Fu J, Luo W, Ma J. 2015. Seasonal variation of CO₂ diffusion flux from a large subtropical reservoir in East China. Atmos Environ. 103:129–137.
- Wang F, Wang B, Liu CQ, Liu X, Gao Y, Zhang J, Li S. 2014a. Changes in nutrient ratios and phytoplankton community structure caused by hydropower development in the Maotiao River, China. Environ Geochem Health. 36:595–603.

Wang F, Yu Y, Liu CQ, Wang B, Wang Y, Guan J, Mei H. 2010. Dissolved silicate retention and transport in cascade reservoirs in Karst area, Southwest China. Sci Total Environ. 408:1667–1675.

- Wang JF, Chen JG, Ding SM, Guo JY, Christopher D, Dai ZH, Yang HQ. 2016b. Effects of seasonal hypoxia on the release of phosphorus from sediments in deep-water ecosystem: a case study in Hongfeng Reservoir, Southwest China. Environ Pollut. 219:858–865.
- Wang J, Li C, Duan X, Chen D, Feng S, Luo H, Peng Q, Liao W. 2014b. Variation in the significant environmental factors affecting larval abundance of four major Chinese carp species: fish spawning response to the Three Gorges Dam. Freshwater Biol. 59:1343–1360.
- Wang S, Fu BJ, Piao SL, Lu YH, Ciais P, Feng XM, Wang YF. 2016a. Reduced sediment transport in the Yellow River due to anthropogenic changes. Nat Geosci. 9:38–42.
- Wang SL, Liu CQ, Yeager KM, Wan GJ, Li J, Tao FX, Lue YC, Liu F, Fan CX. 2009. The spatial distribution and emission of nitrous oxide (N_2O) in a large eutrophic lake in eastern China: anthropogenic effects. Sci Total Environ. 407:3330– 3337.
- Wang SL, Yeager KM, Wan GJ, Liu CQ, Wang YC, Lu YC. 2012. Carbon export and HCO₃⁻ fate in carbonate catchments: a case study in the karst plateau of southwestern China. Appl Geochem. 27:64–72.
- Wang X, Dong Y. 2003. Review of hydropower resources and development in the world. Water Resour Elect Power. 29:3–14. Chinese.
- Ward JV, Stanford JA. 1983. The serial discontinuity concept of river ecosystems. In: Fontaine TD, Bartell SM, editors. Dynamics of lotic ecosystems. Ann Arbor (MI): Ann Arbor Science Publications; p. 29–42.
- Ward JV, Stanford JA. 1995. The serial discontinuity concept: extending the model to floodplain rivers. Regul River. 10:159–168.
- Winemiller KO, Mcintyre PB, Castello L, Fluetchouinard E, Giarrizzo T, Nam S, Baird IG, Darwall W, Lujan NK, Harrison I, et al. 2016. Development and environment. balancing hydropower and biodiversity in the Amazon, Congo, and Mekong. Science. 351:128–129.
- World Bank. 2009. Frequently asked questions on World Bank support to hydropower. https://openknowledge.worldbank. org.
- Wu J, Huang J, Han X, Gao X, He F, Jiang M, Jiang Z, Primack RB, Shen Z. 2004. The Three Gorges Dam: an ecological perspective. Front Ecol Environ. 2:24–248.
- Xiao Y, Li Z, Guo J, Fang F, Smith VH. 2016. Succession of phytoplankton assemblages in response to large-scale reservoir operation: a case study in a tributary of the Three Gorges Reservoir, China. Environ Monit Assess. 188:1–20.
- Xie P. 2003. Three-Gorges Dam: risk to ancient fish. Science. 302:1149.
- Zarfl C, Lumsden AE, Berlekamp J, Tydecks L, Tockner K. 2015. A global boom in hydropower dam construction. Aquat Sci. 77:161–170.
- Zhou T, Nijssen B, Gao H, Lettenmaier DP. 2016. The contribution of reservoirs to global land surface water storage variations. J Hydrometeorol. 17:309–325.
- Ziv G, Baran E, Nam S, Rodriguez-Iturbe I, Levin SA. 2012. Trading-off fish biodiversity, food security, and hydropower in the Mekong River Basin. P Nat Acad Sci USA. 109:5609– 5614.